
WHAT'S IN A NAME?

DUN LEARY · KINGSTOWN · DÚN LAOGHAIRE

A VISUAL HISTORY CELEBRATING THE CENTENARY OF THE TOWN'S NAME CHANGE IN 1920 DURING THE WAR OF INDEPENDENCE

2 NOVEMBER 2020 - 31 JANUARY 2021

LEVEL 3, DLR LEXICON, HAIGH TERRACE, MORAN PARK, DÚN LAOGHAIRE







DÚN LAOGHAIRE A BRIEF HISTORY

From kings of Tara to monarchs of Britain, the ancient town of Dún Laoghaire has hosted its share of dignitaries over the centuries. The name rhymed with 'Mary' to eighteenth century Dubliners and referred to the fort of a notable person named Laoghaire, often identified as Lóegaire, son of Niall of

the Nine Hostages, a fifth century contemporary of St Patrick. Before him, there is evidence of settlement in the general area dating back to around 6,000 years ago. The region has always combined the two aspects of the maritime and rural hinterland in its story.



The coastal area only became populated during the nineteenth century after a network of military roads linked defensive Martello towers. The harbour and railway established the town's reputation by the 1830s. The area rapidly expanded to become a desirable residential location and a thriving centre for trade and commerce. It was a town

of great contrasts for most of the nineteenth century, ranging from wealthy Italianate villas and prestigious yacht clubs to wretched slums and tenements. Famous politicians, royals, celebrities and even a papal legate used the ferry terminals over the last 200 years.





Throughout the twentieth century, Dún Laoghaire continued to expand towards the mountains, extending the suburban reach. The town merged with other coastal townships in 1930 to form the Borough of Dún Laoghaire. Dún Laoghaire town underwent extensive regeneration in the mid-1990s; County Hall was extended, a new ferry terminal was built and a 600-berth marina was developed, new apartments and offices were erected. The new Bloomfields Shopping Centre opened in May 1997 in place of St Mary's Dominican Convent. Much of this activity stemmed from the establishment of







malgamation of the Urban Districts of Blackrock Killiney/Ballybrack, Dalkey and Dún Laoghaire in 1930.

Dún Laoghaire-Rathdown County Council in January 1994 together with the other Dublin local authorities of Fingal, South and Dublin city. It marked the end of the Borough of Dún Laoghaire.

Today, Dún Laoghaire-Rathdown has a population 218,018 according to the 2016 census. It is a thriving cultural centre attracting international and national authors to high profile literary, music and poetry festivals over the years such as the Dún Laoghaire Summer Festival, Mountains to Sea dlr Book Festival and dlr Library Voices and major sporting fixtures such as Ironman, Volvo Regattas and Tall Ships.



HERALDRY AND COATS OF ARMS

IN DÚN LAOGHAIRE

A ramble around the town reveals many past traces of the County's governance. The civic arms of local corporate bodies abound in Dún Laoghaire and take at least three forms. Their iconography adds to the rich and varied visual history of the town.

FIRST COAT OF ARMS: KINGSTOWN TOWNSHIP, c. 1834-1929.

These civil arms include the following iconographic symbols:

- Trefoil, or Shamrock The symbol of Ireland but in this case it is taken from the seal of Rathdown No.1 Rural District Council. Kingstown lay within the old barony of Rathdown.
- Skep A domed straw beehive symbolising industry.
- Crown This represents British Imperial connections with the name Kingstown, when it was renamed after the visit of George IV. The George IV State Diadem created in 1820 continues to be used in coronations and state occasions in Britain.
- Viking Ship The ship represents the Viking associations of this coastal and maritime area.
- Castle or Tower This may represent the old dún or fort of King Laoghaire

The Kingstown Town Commissioners, or KTC, did not have a permanent base until the magnificent County Hall building was built by John L. Robinson in 1880. Here the crest is seen to its greatest effect in stained glass, painted stonework and is incorporated in the ironwork of the grand staircase. Robinson was also responsible for the Gothic spire of St. Michael's Church. He was Chairman of the KTC. The popular

People's Park opened on 29 September 1890 by Robinson proudly announces the KTC in glorious iron strapwork and lists all the sitting Commissioners in an elaborate plaque in the park.



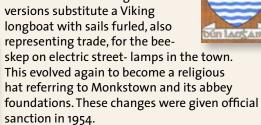


The insignia continued to be used for the Kingstown U.D.C. (Urban District Council) 1898-1920 and Dún Laoghaire U.D.C. 1920-1929.

SECOND COAT OF ARMS: BOROUGH OF DÚN LAOGHAIRE, 1930-1993

For a time it was decided to continue to use the Seal of the Dún Laoghaire U.D.C. for the new Borough Council. Over time various elements were altered unofficially to remove the

more Imperial references. The form of an Irish crown with its distinctive jagged features for King Laoghaire and Dún Laoghaire's ancient origins replaced the crown of George IV. Later





THIRD COAT OF ARMS: DÚN LAOGHAIRE-RATHDOWN COUNTY COUNCIL COAT OF ARMS AND THE COUNCIL LOGO, 1994-PRESENT

The coat of arms of the county used on formal and ceremonial occasions was designed by the Office of the Chief Herald. It was selected from two designs which were put on display with comments invited from the general public in 1994. It features the following new symbols in addition to retaining the Irish Crown, the Shamrock and the Viking ship:

- Oak Branch with Acorns represents the ancient wooded nature of the entire county and the aspiration for conservation of its natural environment.
- Mountain / Hill (triangle) This represents the hills and part of the Dublin Mountains to the south and south west of the county.
- The Sea represents the maritime tradition of the county and its importance for trade and recreation. It also represents the common coastline of the two former administrative areas unified by the Council.
- Council logo A simplified representation of the Dún Laoghaire-Rathdown County Council identity, takes its inspiration from the Council Motto.



The motto on the coat of arms of the County Council, used on ceremonial occasions reads Ó *Chuan go Sliabh*, which translates as 'From the Harbour to the Mountain' and the Irish crown in the device is that of Lóegaire mac Néill.



A KING'S TOWN

Dunleary emerged in the first quarter of the nineteenthcentury as a fashionable marine resort and yachting centre. As one of the largest artificial harbours in the world,

equipped with a newly-established rail service, the town served as an important gateway to Ireland and Dublin, the capital city.

THE PLATE SERVICE

THE PLATE SER

The visit of King George IV who took his departure from Ireland here in 1821 changed both the name and the role of old Dunleary, thereafter Kingstown. The town and harbour would serve as an arena of reception for British monarchs on

Washing 10 mg and the state of the state of

Souvenir postcard of the visit of King Edward VII and Queen
Alexandra to Ireland in 1903.

tour. Queen Victoria visited Ireland on four occasions during her reign, Edward VII three times, and George V once; each time they stopped off at Kingstown to well-orchestrated receptions.

These royal visits attracted enormous public interest with their aura of pageantry and spectacle. Visits provoked rivalry between adjacent townships and institutions who vied to showcase their loyalty to the crown in expressions of welcome that many more nationalist-leaning commentators



saw as abject servility. Sandyford even erected a triumphal arch for George V to mark his visit to the Leopardstown Races in 1911.

The royals were always happy to meet representative figures of the public. Two locals who met with the honour of being addressed 'Sir' were Davy Stephens and Thomas Brown. Stephens was a well-known newspaper-seller for nearly fifty years, counting King Edward VII as one of his satisfied customers. Sir Thomas Brown, a tobacconist at the junction of Lower George's St and Sussex Street was knighted by Edward VII on 26 August 1903 after he presented the king with an address of welcome on his visit to the town a month earlier.



Doed Stand

Royal tours provoked fierce debate within the nationalist community. Local nationalist sporting and cultural organisations pointedly used the old name of Dunleary as a badge of identity. Royal visits served to highlight the ever-deepening rift between constitutional and 'advanced' nationalism which ultimately led to the successful name change in 1920 to Dún Laoghaire.



Queen's Road with the Victoria Fountain, c. 1910



WAR OF INDEPENDENCE

The proposal on 6 July 1920 by Sean Ó hUadhaigh, Sinn Féin councillor, to change the name of Kingstown Urban District Council to Dún Laoghaire was part of a campaign to use local government bodies as levers in the struggle for Irish independence.

Ó hUadhaigh was successful in the municipal elections in January 1920. He was a solicitor and active in the Irish language movement. He later defended Kevin Barry at his trial in October 1920. Dublin County Council became Sinn Féin-controlled from June 1920 and by 5 August the name 'Dún Laoghaire' was officially changed.

The War of Independence intensified and Dún Laoghaire was caught up in guerrilla fighting from late 1920 up to the Truce of 11 July 1921. Local targets included the naval base at the harbour and the Royal Marine Hotel, where officers quartered. British troops, occupying tents by the harbour, often came under gunfire and a curfew was in force after

9pm. IRA Captain Patrick Moran, a grocer's assistant and barman, was responsible for smuggling arms and men in and out of the country via the harbour. He was executed by the British authorities on 14 March 1921.



the War of Independence.

During the night of 25 May 1921, Dublin Brigade HQ ordered a diversionary attack to take place in Dún Laoghaire with the intention of drawing troops from the city. It was notable for a sustained attack on British positions in the town and a fatal clash between two British patrols. The ploy was to distract from a deliberate arson attack taking place that night on the Custom House. Another audacious attack by the local IRA Active Service Unit on the Auxiliaries at the Royal Marine Hotel took place on 19 June 1921. This skirmish left volunteer James McIntosh mortally wounded. Ó hUadhaigh delivered an oration at his funeral.

Following the Truce, Irish delegates to Treaty negotiations in London travelled to England via Dún Laoghaire. When the IRA split over the Anglo-Irish Treaty, virtually the whole of the

Second Brigade in south

URBAN DISTRICT OF DUN LAOGHAIRE NOTICE OF CHANGE OF NAME.

Notice of name change from Kingstown to Dún Laoghaire

County Dublin was against the settlement. South-east Dublin saw two active anti-Treaty columns during the Civil War. They were however unable to hold their position against old comrades who now formed the Free State.

DATES DATES DATES DE LA CONTRACTOR DE LA

Plaque to commemorate the opening of Marine Parade, Dún Laoghaire Urban District Council's first major project after the town name change. The names of both Sean Ó hUadhaigh (in Irish script) and J. William Sullivan, the instigators of the name change, appear with their fellow councillors. cluding local unionists.



MR. GRIFFITH WITH STAFF AND OTHER MEMBERS OF THE DELEGATION TO THE PEACE CONFERENCE IN LONDON

Arthur Griffith, heading the Irish delegation in the negotiation of the Anglo-Irish Treaty, 1921. The delegation travelled from Dún Laoghaire to Holyhead by boat



Kingstown was ideally placed to develop into Ireland's leading point of entry for passenger traffic. The Mail Boat facilitated the arrival of visitors from England and the reputation of the town was further enhanced by royal visits. Visitor guides listed the unique advantages and alluring attractions of Kingstown and it was marketed as another seaside town of the empire, referred to in some literature as the 'Brighton of Ireland'.

Following Irish independence and the change of name, Dún Laoghaire was marketed in much the same way as it had been as Kingstown. Established attractions of the town such as the Pavilion, the piers, promenades and the People's Park continued to bring day trippers and more long term visitors, creating a thriving tourism hub. As an official guide book in the 1930s noted 'It is not necessary to sleep away from Dún Laoghaire for a single night, to enjoy scenic delights and vistas of loveliness without compare'.



Royal Victoria Baths, Kingstown

: Plan at Proming Walters Level



Sea and beach images were popular images for postcards throughout the twentieth century. As the focal point of Kingstown/Dún Laoghaire, the harbour featured heavily in postcards. The East Pier quickly became a favourite promenade to take the fresh sea air or watch the arrival/ departure of the Mail Boat. As recreational sailing grew in popularity, visitors and spectators flocked to the town to watch regattas and other events.





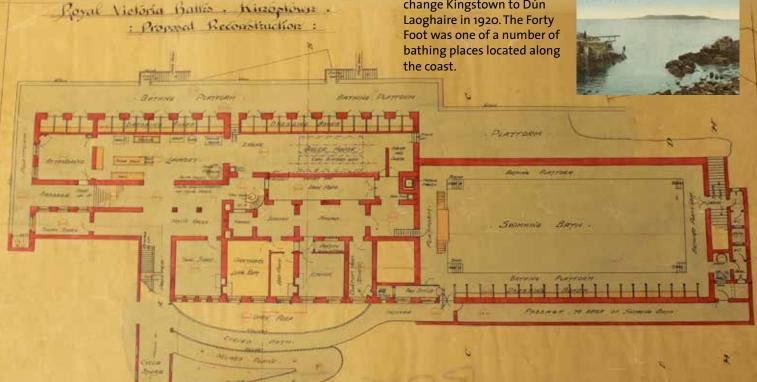
WHAT'S IN A NAME?

DUN LEARY • KINGJTQWN • DÚN LAQGHAIRI

The health benefits of sea swimming provided another draw to the town. The Royal Victoria Baths offered both open sea bathing and indoor baths. The name of the Royal Victoria Baths was changed to Dún Laoghaire Baths at the same

meeting as it was agreed to change Kingstown to Dún Laoghaire in 1920. The Forty Foot was one of a number of bathing places located along the coast.

Scale of Feet



UP THE TOWN





As the main business and commerce quarter of Kingstown/ Dún Laoghaire, George's Street was a hive of activity with a wide variety of businesses including bakeries, banks, chemists, drapers, grocery stores, public houses and tobacconists.

A number of charitable institutions as well as a hospital and schools were also located along the street.



C. Neville Cook was one of a number of photographers operating in the town and his business, selling souvenirs, fancy goods and postcards, was located at 3 Upper George's Street.



At the turn of the twentieth century, many Kingstown shop distinctive look. Postcards show busy streets with trams



PARKS AND PROMENADES

TOURISM IN KINGSTOWN / DÚN LAOGHAIRE THROUGHOUT THE YEARS




While the East Pier was undoubtedly the most popular promenade for residents of the town, a number of walks were advertised on postcards. The Queen's Road promenade was laid out to celebrate the visit of Queen Victoria in 1900. The tree-lined walkway began at the memorial fountain close to the railway station.



The Marine Gardens, overlooking Scotsman's Bay, were laid out during the early twentieth century, and another coastal walkway, known as Marine Parade, running from Dún Laoghaire Baths to Sandycove, was constructed by local officials during the early 1920s. Moran Park was created in 1954.

DUN LEARY · KINGJTQWN · DÚN LAQGHAIRE



Kingstown.

CHECKING-IN

The rapid development of commercial hospitality in Kingstown is evident in that it was regarded as the most expensive place for food and lodging in Ireland in 1830. As the number of hotels grew and competition increased, businesses often produced their own postcards as a convenient way to advertise.







Hayes' Royal Hotel, later redeveloped as the Royal Marine Hotel, was one of the first hotels to open in Kingstown (1820s). It is the only surviving nineteenth century hotel in Dún Laoghaire today. The prominent Salthill Hotel near Old Dunleary began life as the 'Dublin and Kingstown Railway Hotel and Tavern'.



The demand for hotels, boarding houses and restaurants grew and detailed lists of hospitality businesses were available for consultation at the Town Hall.







From the time of its construction in 1903, the Pavilion Theatre was advertised as providing 'first class entertainments' in Kingstown. The impressive and unusual structure, built almost entirely of timber and glass, stood in an imposing position opposite the railway station.

The building contained a large and spacious concert hall that was used for concerts, dances and variety shows. The Irish tenor John McCormack performed to a packed Pavilion concert hall in 1908.





DUN LEARY · KING/TOWN · DÚN LAOGHAIRE

The Pavilion also hosted a roof-top walkway, tea-rooms, a smoking room, and ladies' and gentlemen's reading rooms. The Pavilion Gardens to the rear of the building included a waterfall, archery and tennis courts; the area was frequently used for firework displays.



Following a disastrous fire in 1915, the Pavilion building was modified and rebuilt as a cinema, known as the Pavilion Picture Theatre. The Pavilion complex was closed entirely in 1984. The site was redeveloped in recent years with a mix of retail and residential facilities. A new theatre, aptly named 'The Pavilion' was opened on the site.

TOURISM IN KINGSTOWN / DÚN LAOGHAIRE THROUGHOUT THE YEARS

While images were used on visiting cards, letterheads and other paper material from the eighteenth century, it was not until the 1880s that postcards began to be printed with small sketches and vignettes. Early postcards were printed in monochrome but postcard printers rapidly realised the commercial benefits of printing in colour. Surprisingly, it wasn't until 1894 that the Royal Mail gave permission to print picture postcards.

Illustrated postcards quickly became a phenomenon and humorous scenes were a popular feature.



As the holiday postcard evolved, some of the bestselling cards were those that were cut into specific shapes with flaps that opened to reveal a strip with smaller views of the specific holiday resort.

It is quite clear that many of our novelty Kingstown postcards follow a template and the setting could just as easily be Brighton, Blackpool, Whitby or Worthing.





















H



T KINGSTOWN.

WHAT'S IN A NAME?
DUN LEARY - KING/TQ-VM - DÚN LAQGHAIRE

Humorous or novelty postcards became a key feature of card design during the twentieth century; the popularisation and affordability of seaside holidays led to the use of bawdy and oftentimes risqué humour.

The saucy postcard became a staple of the seaside holiday, particularly in Britain. While these postcards oftentimes shocked more sensitive members of society and attracted the attention of censors, they display a cheery innocence and retro naivety to twenty first century eyes.



Here I am by the silvery sea. What would you say to a dip with I



Clicked at last, and by gum, I do feel Goosey! At Dun Laoghaire







AT DUN LAOGHAIRE.

WHAT'S IN A NAME?

DUN LEARY - KING/TSVM - DÚN LASGHAIRE

EMIGRATION

The harbour at Kingstown/Dún Laoghaire served as a departure point for generations of Irish emigrants who left

their homeland to make a better life abroad. Carlisle Pier was known by some as the 'pier of tears', a place where final goodbyes and last embraces were exchanged. Many left who were never again to return to Ireland's shores.





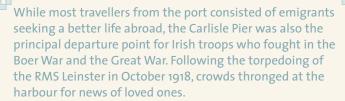


Waiting to board at Carlisle Pier, c. 1920.

Passengers at the harbour, c. 1920

The transfer of the mail service from Howth to Kingstown in 1826 secured the town as the primary mail and passenger link with Britain. From 1800 until 1921, movement from Ireland to England was treated as internal migration. Emigration from Ireland rose steadily during the nineteenth century and was exacerbated by the Great Famine. From train to Euston Station in central London. The journey from Kingstown could often be the first step on a much longer

1848, Irish emigrants arriving in Holyhead could take a direct and perilous route to the New World. Canada and the United States were popular destinations for Irish emigrants.





Dún Laoghaire continued to serve as an embarkation point for emigrants after Irish independence. The number of emigrants leaving Ireland rose alarmingly in the years following World War Two, with many citing poverty, unemployment and restlessness as the cause for their departure. Britain provided more jobs with better wages and

many Irish emigrants found work in areas like industry and services. The London Irish Centre, established in 1955, was purposely located close to Euston Station so that Irish travellers disembarking from the Holyhead train could locate the centre easily.



The advent of commercial air travel in Ireland provided easier means of movement and passenger traffic was discontinued from Carlisle Pier following the construction of a ferry terminal at St Michael's Wharf in 1995. However with



The Carlisle Pier was sometimes

PLACENAMES:

TRANSLATIONS FROM THE IRISH LANGUAGE

Local placenames in Dún Laoghaire-Rathdown are derived from multiple sources. Approximately half of the placenames in this county are derived from the Irish language. Other influences include topography and landscape; religious and social history; the colonial legacy; legend and mythology; the Italianate influence, and some personal names. Not all derivations can be explained with absolute certainty but this panel highlights placenames of Irish origin.



Gortmore, Dundrum. The name of the property was changed to Gort Muire (Maryfield) after it was purchased by the

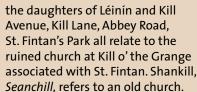


Names of Irish origin include Dún Laoghaire, Dún Laoghaire, the fort of Laoghaire; Rathdown, Rath an Dúin, the ringfort of/near the fortress; Dundrum, Dún Droma, fortress on a ridge; Taney, Teach Naithí, the house of St. Nathy; Booterstown, Baile an Bhóthair, town of the road; Glasthule, Glas Tuathail, O'Toole's stream; Ballinteer, Baile an tSaoir, town of the craftsman, Clonard,



The influence of geology is evident in the case of Blackrock, Carraig Dubh; Carriglea or Carraig Liath, literally grey stone, indicates granite. Glencullen, Gleann Cuilinn, holly glen, owes its name to local flora as do names featuring heather, holly and hazel. Fauna also features in Glenamuck, Gleann na Muc, which means valley of the pigs, not to be confused with Glenageary, Gleann na qCaorach, valley of the sheep!


Placenames beginning with Kill, generally indicate a religious origin, derived from the Irish *cill*, meaning church. Examples include Killiney, Cill Iníne Léinín, the church of







Leopardstown is first referred to as Ballenelowre in 1534, and derives from Baile na Lobhar, literally Lepers' town, from St. Stephen's lepers' hospital established in 1230. Galloping Green is reputedly associated with it, suggesting that travellers hastened past the leper hospital! Finally, just off the road from nearby Leopardstown Road is the the Irish Fé Dheireadh, meaning 'at last'.



PLACENAMES:

COLONIAL TO REPUBLICAN

The colonial legacy is unavoidable in the town of Dún Laoghaire, formerly Kingstown. Further reminders are George's St. named after King George IV. The various lord lieutenants and members of the royal family are represented in York St., Cumberland St., Northumberland, Haddington and Sussex. There is an older colonial legacy also, celebrated in the names Dalkey and Bullock, both of Scandinavian origin dating from Viking times. Some names are of Norman origin such as Cornelscourt and Rochestown.





Personalities prominent in Irish nationalist history

feature in local placenames, in particular in many of the adjoining suburbs: Charles Stewart Parnell, Michael Davitt, Patrick Sarsfield, Wolfe Tone and Robert Emmet are represented. The fiftieth anniversary of the 1916 Rising prompted use of the names of some of the leaders from that time: Roger Casement, Patrick Pearse and Rory O'Connor. Moran Park and McIntosh Park refer to Patrick Moran and James McIntosh both of whom worked in Dún Laoghaire and played Commemorative postcard or Charles Stewart Parnell key roles in the War of Independence.



A significant number of names of Italian origin are a testament to a fascination with classical culture among the aristocracy, many of whom would have embarked on the Grand Tour. These include Vico, Nerano, Tivoli, Frascati, Sorrento, Maretimo. Add to this a sprinkling of names of French origin: Montpelier,

Bellevue, Granville and Cluny, the latter of which derives from the St Joseph of Cluny order of nuns.

There are many names from other places in Ireland too: Idrone Terrace is named after a barony in Carlow: Achill Road, Ardagh Avenue, Breffni Road are other examples. This can reflect the



ees and shrubs from the Holy Land.

was named after a


place of origin of a developer. Some personal names crop up, typically of people prominent during the early years of Dún Laoghaire in the nineteenth century. These include Crofton Rd. after the Harbour Master of Kingstown, Capt. F.G. Crofton and Crosthwaite Park after local businessman John Crosthwaite.



There are many streets named after the Packenham family (Lord Longford) and the Vesey family (Viscount de Vesci and Baron Knapton). The families came into joint possession of the extensive Monkstown estate during the late eighteenth century and were responsible for a great deal of residential development during the nineteenth century.







THE SÉAMUS KEARNS POSTCARD COLLECTION

AT DLR LEXICON

The golden age of the pictorial postcard was the decade from 1900-1910. Their success was partly due to their low cost and prompt delivery. Postcards are attractive and quickly become collector's items.

In 2019 the Library Service acquired almost 700 local postcards in the sale of the Seamus Kearns Postcard collection. While a modest percentage of the estimated 100,000 postcards collected by Seamus Kearns (1929-2014), it is an important addition to the Library Service's collection.





A resident of Killester, Kearns worked for the Automobile Association and amassed his collection over fifty years. He was an expert on postcards and wrote on their history

and design development. He was a member of the Old Dublin Society, the Irish Philatelic Society and Irish Picture Postcard Society. His collection sold for a total of €130,000, a world record for a collection of picture postcards held by a single owner.




British postage stamps issued with a new overprint 'Saorstát Éireann', 1922.

Publishers in Britain, Ireland, Germany and elsewhere produced cards for the Irish market. Local Kingstown producers included Bradford's, C. Neville Cook, Francis Dixon and Walton. Neville Cook was a local photographer, councillor, taxi-man and owner of a fancy goods shop at 3 Upper George's Street. Francis Dixon had a newsagents shop at 87 Lower George's Street. Some postcards were produced especially for local hotels and others show individual private homes produced from door-to-door sales.



Many postcards of Kingstown and Dún Laoghaire depict a set series of themes and locations.



A selection of postcards celebrate and record particular national or local events such as royal visits to Kingstown and the Eucharistic Congress. Such postcards are now regarded by social historians as a vital source documenting both specific events and more general topics of rural and

urban life. By adding the Seamus Kearns material to our collection, we can make these invaluable resources available to researchers of the future.



